



User Manual

Website <u>www.pollingboothdarbhanga.in</u>. Get all information of Booth on your finger tips:

Requirement: (Smart Phone, Desktop or Laptop)

- It will work on any iOS or Android based smart mobile or Window / Mac book Desktop / Laptop with any network operator internet connection or wifi. If Device is GPS enabled then users can see their current location too.
- Website can be opened in any web browser (Chrome, Firefox, Microsoft Explorer, UC Browser Etc.)





Scan QR Code by QR Scanner app from mobile phone. The scanner will directly route web browser to website <u>www.pollingboothdarbhanga.in</u>

Scan Me



✓ Type <u>www.pollingboothdarbhanga.in</u> in address bar

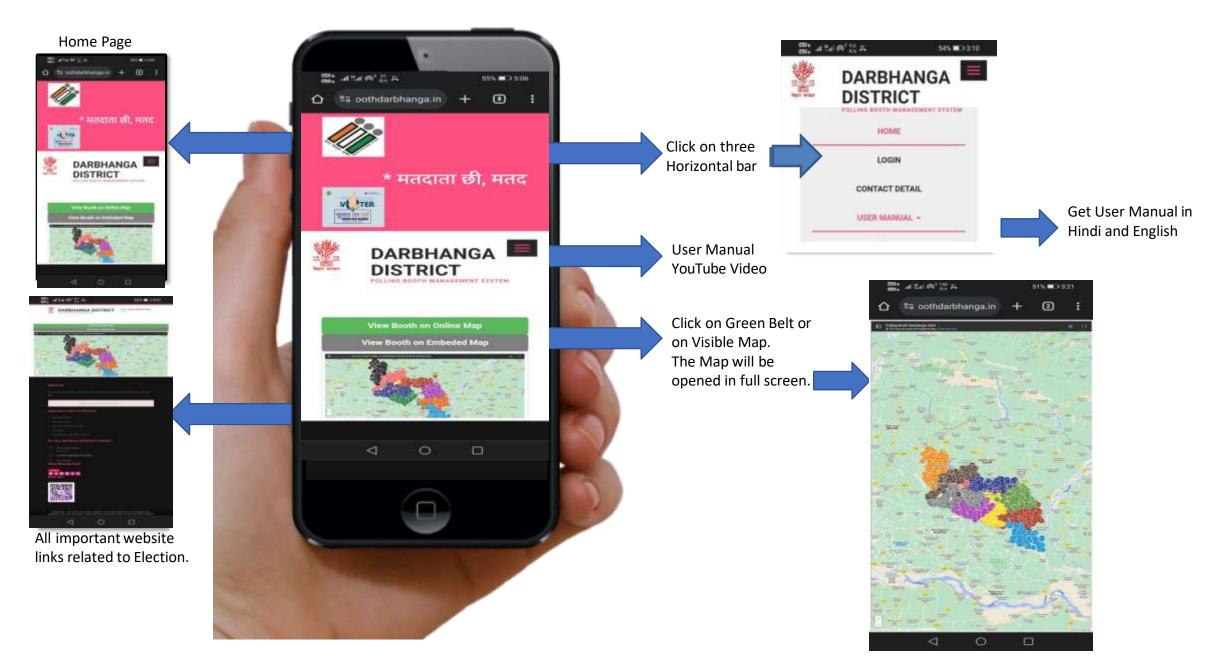
50% = 2:55

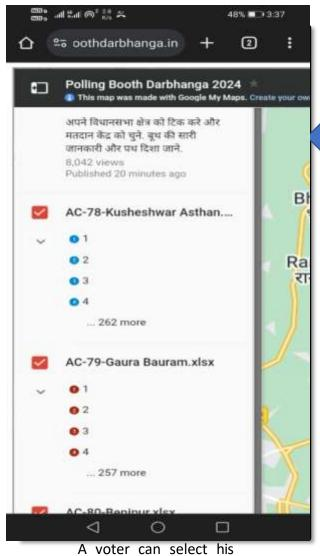
k 1

<

•

Website will be opened with following information





A voter can select his Constituency and Booth



The size of Map & Blue belt with headline can be increased by dragging it with two fingers on touch screen



User / Voter can get constituency wise all information related to his Booth.

Booth No.

Constituency Name & No.

23

78

Birmal Dirital

ülmir-

hidle

theitseest

1090

100

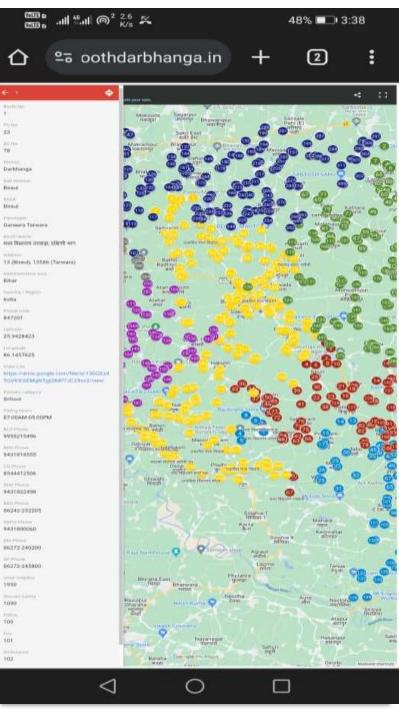
801C 102

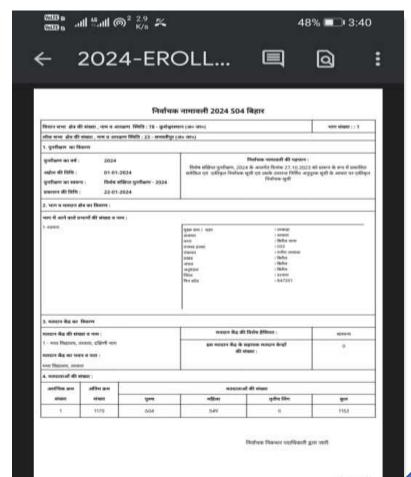
Booth Name, District, Sub Division, Block, Panchayat, Ward/Thana No., Address

Voter List Download Link

Voting Time

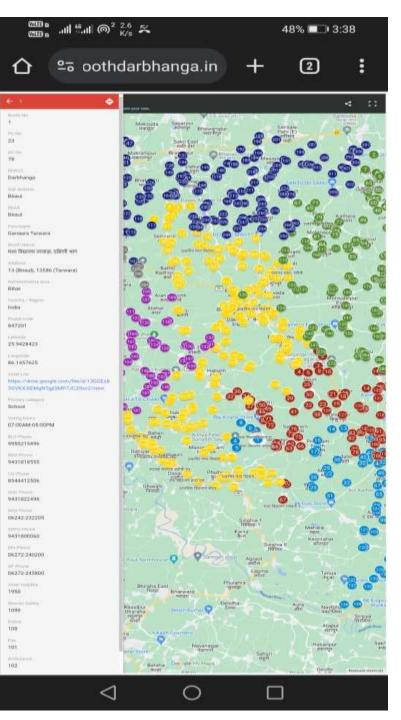
Officers & Emergency **Contact Numbers**











☆ ≌a oothdarbhanga.in +

۰



PC No.

23

AC No 78

.....

Darbhanga

Sub Div

Biraul

Binck Biraul

Panchavat

Ganaura Tarwara

Booth Name

मध्य विद्यालय तरवाड़ा, उत्तरी भाग

Address 13 (Biraul), 13586 (Tarwara)

Administrative area Bihar

Country / Bargion

India Postal code

847201

25.9510736

Longitude 86.1441959



\$14A/ 2010

MINC.

Sheohar

Kante.

Muzaffarput

3

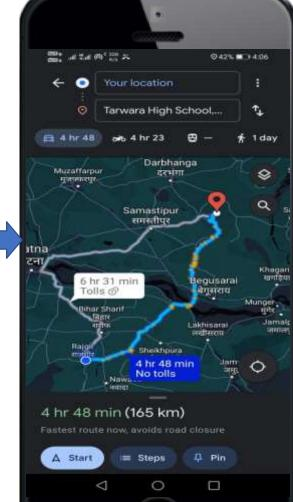
:



Symbol, The direction to Booth Location will be shown on Google Maps.

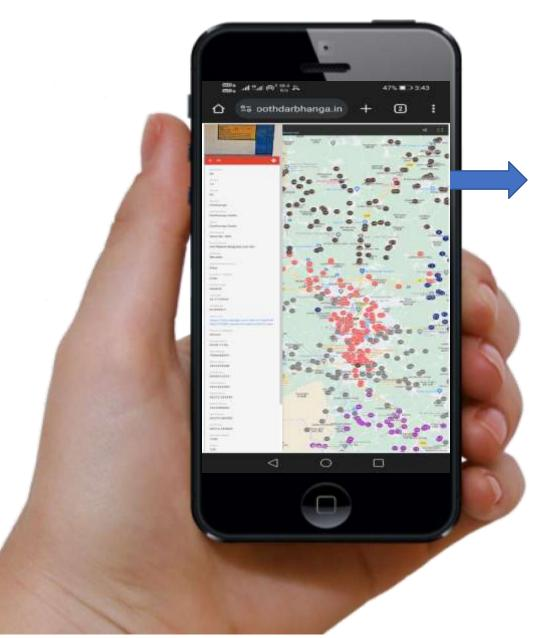
The User can see Shortest Path, Alternate Routes, Travel Time, Real Time Traffic & Distance.

The Maps shows directions with each turns with distance.



man at ta m' 11 5 041% = 34.06 4 hr 48 min (165 km) Steps Your location Head east on Bihar -Mokama Rd/Islampur-Rajgir - Parwatipur Rd Pass by Bhagwati furniture (on the right) 9.7 km Turn right Pass by Anuj Kumar Sho (on the left in 550m) Turn left ← Pass by Modi house (on the left) Turn left onto Mohanpur - Barachatti Rd <--Pass by KOLKATA SHOE (on the left) A Start 1 Show map 4 Pin 0 \bigtriangledown

The Maps shows directions with each turns with distance.



Assured Minimum Facilities available at Booths

Select your Assembly Constituency and on your booth number. You will get all information related to booth with Assured Minimum Facility Photos of Booth

(1) Yellow Signboard, (2) Ramp, (3) Toilet, (4) Fan, (5) Bulb, (6) Booth Front Facia, (7) Hand pump and (8) ELC/Communication.

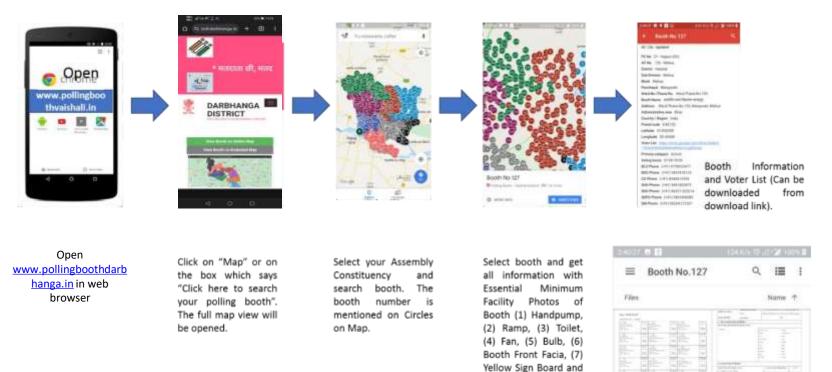




Mobile Application Process (Offline):

- Open Google Map.
- On the top left of the map, click on three horizontal bars.
- Click on Offline Maps, select your area and download.
- Open website <u>www.pollingboothdarbhanga.in</u> in web browser and follow below steps to access offline maps. For voter list download, internet access is required and after download it can be used offline too.

Note: To use offline map, the map should be downloaded online every time before use.



S04A126.ment.pdF

004A126P127.pdf

Advantage of using Maps:

- 1. Direct reach to each and every person in this world using Smart Mobile, Tab or Laptop/Desktop.
- 2. All information related to booth is available on one platform. Voter list of each booth including supplementary list can be downloaded.
- 3. Direction to Booth Location from anywhere in this world with traffic details and journey time.
- 4. Satellite imagery, aerial view, street maps, real-time traffic conditions, and route planning for traveling by foot, car, bicycle, or public transportation.
- 5. Advantageous in tracking booths by Task Force, Military Forces, Police and other Armed Forces & Guards.
- 6. Check and verify of Essential Minimum Facility of Booths.
- 7. This map can be shared to friends, family via email, whatsapp or on social media.
- 8. The Map & voterlist can be downloaded and can be used offline.
- 9. The map on website can be used on desktop mode (if google map app is not supporting sometime due to network issue).
- 10. All Ten constituencies are in different colours, so it is pleasing in look and easy to select own constituency.
- 11. Booth Numbers are mentioned on the location (which is in colourful circle) to locate booth effortlessly.
- 12. This application is very easy and amusing in use.